Association of Ontario Land Surveyors



Practice Manual

Awards by Boundary Line Commissioners by Township

THIS ARTICLE WAS COPIED FROM SECTION 5.2 OF THE ASSOCIATION'S 1973 "MANUAL RELATING TO SURVEYS AND SURVEYORS" WITHOUT ANY ATTEMPT TO VERIFY ITS CONTENTS. THE INFORMATION AND STATEMENTS IN THIS ARTICLE SHOULD, THEREFORE, NOT BE RELIED ON UNTIL VERIFIED BY THE INDIVIDUAL SURVEYOR.

TO ALL MEMBERS,

re: INDEX OF AWARDS OF THE BOUNDARY LINE COMMISSIONERS

The index of the Awards of the Boundary Line commissioners has been completed by the Ministry of Consumer and Commercial Relations. Their letter to us stated:

"While the Legal and Surveys Standards Branch considers the effect of an Award handed down by the Boundary Line Commissioners, authorized under 1st Vic. Cap.19, 1837-38, as amended by 3rd Vic. Cap. 11, 1840, to be conclusive, the effect of each Award is a matter to be determined, in each instance, by the practising surveyor during the course .of his related survey.

"The area of search for these Awards was as follows:

- (1) In each Land Registry Office, where an Award might have been filed;
- (2) The .Survey Records Office of the Ministry of Natural Resources; AND
- (3) The Archives of Ontario.

Association of Ontario Land Surveyors



Practice Manual

Awards by Boundary Line Commissioners

"The Act, up until the amendment of 1840, required Awards to be published in the Upper Canada Gazette, and the Award and plan of the boundaries to be filed in the office of the Surveyor General of the Province and in the proper Land Registry Office. After the Amendment, Awards were no longer required to be published, and the Awards and plans were filed only in the Land Registry Offices.

"The search in the Land Registry Offices disclosed 89 Awards and/or plans, which, in most instances, were not numbered nor indexed. One should keep in mind that these plans were lodged in those off ices (1839-1843) before the advent of the geographic abstract index as used today. A copy of each Award and/or plan found in a Land Registry Office was recently made and this copy was deposited in the Land Registry Office in which it was found and given a deposit number.

"Anyone wishing to view or obtain a copy of these Awards should refer to the right hand column of the Index for the deposit number and order the Award from the appropriate Land Registry Office.

"As mentioned above, Awards and/or plans were required to be filed in the Surveyor General's office up to the date of the Amendment of 1840. The Survey Records Office of the Ministry of Natural Resources has an index of the Awards filed with the Surveyor General. We have enclosed a copy of that index, the contents of which have been incorporated into the Index that this Branch has compiled.

"Finally, a copy of each Award published in the Upper Canada Gazette was obtained from the Archives of Ontario (copies enclosed) and reference to these Awards was also incorporated into the Index.

"While the above investigations were reasonably exhaustive, we are sure that there are a number of Awards that we were unable to discover, in fact, we did note certain reference to Awards which we were unable to find.

"To ensure that the information on Boundary Line Commissioners Awards is readily available, the Ministry recommends as follows:

(a) that the Association make a copy of the Index available to all practising surveyors, and ultimately that it be incorporated into the listings in the Ontario Land Surveyors Manual;

(b) that the Association make a copy of the Awards, published in the Upper Canada Gazette, available to surveyors, to avoid numerous requests to the Archives of Ontario (A COPY OF THESE AWARDS IS I N THE FILES AT THE ASSOCIATION OF ONTARIO LAND SURVEYORS OFFICES);

(c) that the Association request that any surveyor knowing of any Awards and/or plans not listed in the Index, submit a copy to this office, so that we can incorporate reference to them into the Index."

The Association of Ontario Land Surveyors wishes to thank the Ministry of Consumer and Commercial Relations, Legal & Surveys Standards Branch, for the preparation of this Index which, in our opinion, is a very worthwhile project and we know that the profession will find it very useful.

signed

Lorraine Petzold, 0.L.S. Secretary

Association of Ontario Land Surveyors



Practice Manual

Awards by Boundary Line Commissioners


LIST OF AWARDS

LIST OF AWARDS BY THE BOUNDARY LINE COMMISSIONERS OF THE VARIOUS DISTRICTS UNDER AUTHORITY OF 1ST VIC. CAP. 19, 1837-8 as AMENDED BY 3RD VIC. CAP. 11, 1 8 4 0


PREPARED BY THE

Ministry of Consumer and Commercial Relations, Legal & Surveys Standards Branch


1984




<u>Township</u>	Description of Lands Affected	Documents	Date of <u>Documents</u>	Filed in Land Reg. <u>Office</u> <u>On</u>	Published in Upper Canada <u>Gazette</u> <u>On</u>	M.N.R. Index No:	Certified Copy Deposited In Registry Office Off. Under <u>No. Dep. No.</u>
Adolphustown	Concession 3, west half of Lot 25	Plan & Award	Apr. 16, 1840	*			29 131114
Adolphustown / Fredericksburgh	Concessions 4 & 5	Award	Nov. 15, 1839				29 131111
Alfred	Concession 3, limit bet. East and west half of Lot 29	Award	Jan. 7, 1840	Jan. 30, 1840 Feb. 13, 1840			
Ameliasburgh	Concession 1, 2, & 3, Lots 64 to 106 (Reversed on appeal - Delong v. Striker (1841) 6 O.S. 137 (C.A.))	Plan & Award	Aug. 13, 1839	*	Mar. 19 & 26, 1840 Apr. 2, 9 & 16, 1840	15, 16, 19	47 88278
Ancaster	Concession 3, east limit of Lot 24 (also establishes line bet. Lots 16 & 17, Con. 3 as governing line)	Plan & Award	Nov. 28, 1840	May 29, 1841			62 266967 CD
Ancaster	Concession 3, Line bet. Lots 16 & 17	Plan & Award	Mar. 29, 1839	Oct. 28, 1839	Nov. 14, 1839 Nov. 21, 1839 Nov. 28, 1839	7-11 (incl.)	62 266965 CD
Ancaster	Concession 3, Line bet. Lots 26 & 27	Plan & Award	July 27, 1842	Mar. 7, 1843			62 266968 CD
Ancaster	Concession 3, line bet. Lots 27 & 28	Plan & Award	Aug. 3, 1842	Mar. 7, 1843			62 266969 CD
Anderdon / Sandwich	Road allowance bet. Part of Lot 42, Con. 1 Anderdon and Lot 1, Con. 1, Sandwich	Plan & Award	Apr. 7, 1840	Jan 19, 1841			12 899439
Athol (formerly Hallowell)	Concession 1 south of East Lake, Lots 1 to 18	Award	Dec. 16, 1839	Oct. 13, 1840	Oct. 22, 1840 Oct. 29, 1840 Nov. 5, 1840	1, 2, 3	47 88275
Bertie	Concession 1 on the Niagara River, south boundary of Lot 1, and boundaries of Lot 3	Award	Aug. 17, 1840	*			59 421870
Bertie	Concession 1 on the Niagara River, Lot 2 and the boundaries of Subdivision of Lot 2.	Award	July 17, 1841	*			59 421868
Bertie	Road allowances between Lot 24 Broken Front Concession and Lot 24, Concession 1 from Lake Erie	Award	Dec. 17, 1841	*			59 374088
Bertie	Concession 2 from the Niagara River, Lot 2 and the subdivision line of Lot 2	Award	July 22, 1841	*			59 421865
Bertie	Concession 3 from the Niagara River, Lots 1 & 2 and the subdivision line of Lots 1 & 2.	Award	July 17, 1841	*			59 421866
Bertie	Concession 2 & 3, southeast and southwest angles of Lot 1; Concessions 1, 2 & 3, from Niagara River, boundaries of Lot 4; and Concessions 1, 2 & 3, subdivision lines of Lot 4.	Award	July 17, 1841	*			59 421869




Township	Description of Lands Affected	Documents	Date of <u>Documents</u>	Filed in Land Reg. <u>Office</u> <u>On</u>	Published in Upper Canada <u>Gazette</u> <u>On</u>	M.N.R. <u>Index No:</u>	Certified Copy Deposited In Registry Office Off. Under No. Dep. No.
Beverly	Concession 7, 8, 9 & 10, front corners of lots.	Award	Mar. 19, 1839	Oct. 31, 1839 Nov. 7, 1839 Nov. 14, 1839	See plans dated Dec. 10, 1836 by James Kirkpatrick and August 1843 by P.V. Elmore at M.N.R.		
Blenheim, South Dumphries, Brantford, Burford, Oakland	Boundary bet. Township of Blenheim & South Dumphries, being east limit of Lot 1, Concessions 1 to 14 (Incl.)	Plan & Award	Sept. 14, 1841	Apr. 11, 1842			41 293329 (See Footnote 6)
Blenheim	Concession 1, line in Lot 14	Plan & Award	Feb. 26, 1841	Sept. 21,1841			41 293328
Blenheim	Concession 9, line bet. Lots 4 & 5	Plan & Award	Sept. 24, 1840	Apr. 8, 1841			41 293327
Blenheim	Road allowance bet. Concessions 11 & 12, 12 & 13, 13 & 14. Road allowance bet. Lot 6 & 7, 12 & 13, 18 & 19 through Concessions 12, 13 & 14. Front corners of Lots in Concessions 12, 13, & 14. Method of running side lines in Concession 12, 13 & 14. Above road allowances established as 66' wide.		Oct. 12, 1842	May 31, 1843			41 293332
Brantford, Burford Oakland, Blenheim, South Dumphries	Boundary bet. Townships of Brantford and Burford and bet. Brantford & Oakland, being Lot 1, Concession 1 to 5 (incl.) southwest limit of Kerr Tract; southwest limits of Lot 1, Ranges 1, 2, West of Mount Pleasant Road, and southwest limit of Lot 1, Ranges 1, 2, 3 & 4, east of Mount Pleasant Road	Plan & Award	Sept. 14, 1841				2 A-278819
Brantford	Range 1 east of Ancaster Road, Lines between Lots 2 & 3 and Lots 3 & 4 south of Ancaster Road	Plan & Award	Mar. 2, 1839	Sept. 3, 1839	Sept. 12, 1839 Sept. 19, 1839 Sept. 26, 1839 Oct. 3, 1839	4, 5, 6	2 A-278818
Burford, Brantford, Oakland, Blenheim, South Dumphries	Boundary bet. Townships of Burford and Brantford being Lot 1, Concessions 1 to 8, Burford.	Plan & Award	Sept. 14, 1841	*			2 A-278819
Burford	Concession 1, line bet. Lots 4 & 5, and line in Lot 4	Plan & Award	Dec. 10, 1841	July 18, 1842			2 A-279879
Burford	Concession 1, line bet. Lots 5 & 6, and line in Lot 6.	Plan & Award	Dec. 11, 1841	July 18, 1842			2 A-279880
Caistor	Concessions 1 to 7 incl., east boundary	Plan & Award July 1, 1842	July 1, 1842	Jan. 4, 1842 (should perhaps be 1843)			30 472685



<u>Township</u>	Description of Lands Affected	Documents	Date of <u>Documents</u>	Filed in Land Reg. <u>Office</u> <u>On</u>	Published in Upper Canada <u>Gazette</u> <u>On</u>	M.N.R. Index No:	Dep Reg Off.	tified Copy posited In gistry Office Under Dep. No.
Camden	Front Con., line bet. Lots 2 & 3	Award	Dec. 20, 1839		Jan. 2, 1840 Jan. 9, 1840 Jan. 16, 1840 Jan. 23, 1840			
Charlottenburgh	Concession 1 front, Lots A & 1.	Plan & Award	Apr. 1, 1840	Jan. 28, 1842			14	58007
Charlottenburgh	Concession 3 south side of River Aux Raisins, Lots 14 to 22 incl.	Plan & Award	Apr. 15, 1840	Jan. 28, 1842			14	58009
Chatham	Front Concession on River Thames, Lots 10 & 11	Award	Dec. 17, 1839		Jan. 2, 1840 Jan. 9, 1840 Jan. 16, 1840 Jan. 2, 1840			
Chatham	Concession 1, Lots 21 & 22	Award	Dec. 20, 1839		Jan. 9, 1840 Jan. 16, 1840 Jan. 23, 1840			
Chatham, Town of	Sixth Street, King Street and limit in Block 'A'.	Award	Dec. 17, 1839		Jan. 2, 1840 Jan. 9, 1840 Jan. 16, 1840			
Chinguacousy	Con. 2 east of Centre Road, limits bet. East halves of Lot Nos. 7 & 8 and bet. East halves of Lots 8 & 9.	Plan & Award	June 8, 1840	June 17, 1840			43	665381
Clinton	Road allowance in front of Con. 1, road allowances bet. Concessions 1& 2, 2 & 3, 3 & 4, 4 & 5, 5 & 6, 6 & 7, 7 & 8 and bet. Con. 8 and Clinton Gore; east and west boundaries of Township of Clinton, northeast & southeast corners of Lot 1, Cons. 1 to 8 (incl.); and northwest and southwest corners of Lot 23, Concessions 1 to 8 (incl.)	Plan & Award	Mar. 22, 1841	Oct. 4, 1841			30	472686
Clinton	Concession 4, northeast corner of Lot 17 and east limit of Lot 17.	Plan & Award	Jan 5, 1842	July 27, 1842			30	472688
Clinton	Cons. 9 & 10, line bet. Lots 19 & 20	Plan & Award	Oct. 1, 1841	Feb. 8, 1842			30	472687
Cornwall & Roxborough	Concessions 1 to 6 (incl.), 9 and Gore bet. Concessions 8 and 9, eastern boundary; Cons. 7 & 8, Line in Lot B.	Plan		Jan. 5, 1841			52	159682
Cornwall	Concession 1 (or Forth Range), limit bet. Lots 27 & 28 and centres of these lots.	Award	Apr. 24, 1839		Nov. 21, 1839 Nov. 28, 1839 Dec. 5, 1839 Dec. 12, 1839			
Cornwall	Concession 3, Lots 4 & 5	Plan	Feb. 25, 1841				52	159681
Dover East	Lot 8, " Pancore Settlement"	Award	Dec. 17, 1839		Jan 23, 1840 Jan. 30, 1840			



Township	Description of Lands Affected	Documents	Date of <u>Documents</u>	Filed in Land Reg. <u>Office</u> <u>On</u>	Published in Upper Canada <u>Gazette</u> <u>On</u>	M.N.R. <u>Index No:</u>	Certified Copy Deposited In Registry Office Off. Under <u>No. Dep. No.</u>
Dumphries South, Brantford, Burford, Oakland Blenheim	Boundary bet. Townships of South Dumphries & Blenheim being Lot 38, Concessions 1 to 11 and Lot 47 Concession 12	Plan & Award	Sept. 14, 1841	*			2 A-278819
Ernestown	Concession 1, Lots 32 and 33	Plan & Award	Apr. 24, 1840	*			29 131116
Ernestown	Concession 6, Lot 40	Plan & Award	Nov. 7, 1839	*			29 131112
Etobicoke	Concessions 2 & 3, Road allowance bet. Lots 31 & 32.	Award	June 10, 1840	June 17, 1840			64 TB 134333
Flamborough (West)	Concession 3, 4, 5 & 6, Brock Road (Road allowance bet. Lots 6 and 7), width of certain lots mentioned in the Plan & Award	Plan & Award	Mar 16, 1839	Nov. 19, 1971	Oct. 31, 1839 Nov. 7, 1839 Nov. 14, 1839	35, 46	62 228215 A.B. (Instrument)
Flamborough East and West	Boundary line bet. East & West Flamborough	Plan & Award	Apr. 13, 1839		Nov. 7, 1839 Nov. 14, 1839 Nov. 21, 1839 Nov. 28, 1839	29, 30, 33, 34	
Fredericksburgh	Concession 2, side lines and front boundaries of Lots 25 to 17	Award	June 20, 1839		Jan. 16, 1840 Jan.23, 1840 Jan. 30, 1840 Feb. 6, 1840	22, 24, 28	
Fredericksburgh	Boundary between Concessions 2 & 3, Lots 25 to 17	Award	June 20, 1839		Jan. 16, 1840 Jan.23, 1840 Jan. 30, 1840 Feb. 6, 1840	24, 25, 28	
Fredericksburgh	Concessions 3 & 4, Lots 18 to 25	Plan & Award	Nov. 5, 1839	*			29 131115
Fredericksburgh	Limit between Concessions 4 & 5, Lots 11, 12 & 13, and division line for Lot 12, Concession 5	Plan & Award	Apr. 30, 1840	*			29 131113
Fredericksburgh	Concessions 4 & 5, Lots 12 to 17	Award	Nov. 5, 1839	*			29 131110
Fredericksburgh / Adolphustown	Concession 4 & 5	Award	Nov. 15, 1839	*			29 131111
Gosfield (South)	Boundary Bet. Lot 1, Con. II & Lot 1, Con. III	Plan & Award	May 11, 1840	Jan. 19, 1841			12 899438
Grantham	Con. 3, S.E. & S.W. Angle Lot 18 & Division Line Lot 18; Con. 4, N.E. & N.W. Angle Lot 18.	Plan & Award	Jan. 28, 1842	Aug. 22, 1842			30 472690
Grantham	Concession 4, S.E. & S.W. Boundary of Lot 7; Concession 5, N.E. Angle & N.W. Boundary of Lot 7.		Aug. 11, 1842	Mar. 7, 1843			30 472691
Grantham	Concession 1, S.E. & S.W. corners and southerly limit of Lot7; Concession 2, N.E. and N.W. corners of northerly limit of Lot 7.	Plan & Award	Oct. 31, 1839			47, 48	
Grantham	Concession 6, N.E. Angle of Lot 19 and Part of interior of Lot 19	Plan & Award	May 13, 1840	Nov. 1840			30 472689




<u>Township</u>	Description of Lands Affected	Documents	Date of <u>Documents</u>	Filed in Land Reg. <u>Office</u> <u>On</u>	Published in Upper Canada <u>Gazette</u> <u>On</u>	M.N.R. Index No:	Certified Copy Deposited In Registry Office Off. Under No. Dep. No.
Hallowell	Concession north-east of Carrying Place, Lot 20 (also establishes east limit of Lot 17 as governing line)	Plan & Award	July 10, 1839	Feb. 15, 1840	Feb. 20, 1840 Feb. 27, 1840 Mar. 5, 1840 Dec 12, 1839	42, 54	47 88271
Hallowell	Concession 1 north of West Lake, Lots 17 & 18	Plan & Award	May 10, 1839	Dec. 5, 1839	Dec. 19, 1839 Dec. 26, 1839 Jan. 2, 1840	57, 58, 59	47 88267
Hallowell	Concession 2, North of Black River, Lots 13 to 21	Plan & Award	Oct. 7, 1839	Apr. 30, 1840	May 7, 1840	51, 52, 53	47 88273
Hamilton	North limit of road allowance between Concessions 2 and 3, in front of Lots 29 to 32	Plan & Award	May 17, 1839		Nov. 28, 1839 Dec. 5, 1839 Dec. 12, 1839	62, 63	
Hamilton	Concession 6, west of Road Allowance bet. Lots 20 and 21	Plan & Award	May 15, 1839		Nov. 28, 1839 Dec. 5, 1839 Dec. 12, 1839	64, 65, 17 (A)	
Harwich	Front Concession on River Thames, line bet. Lots 4 and 5	Award	Dec. 17, 1839		Jan. 2, 1840 Jan. 9, 1840 Jan. 16, 1840 Jan. 23, 1840		
Hawkesbury	Concession 3, Lots 17 & 18.	Award	Jan. 7, 1840		Jan. 30, 1840 Feb. 13, 1840		
Hillier	Concession 2, boundary bet. east and west halves of Lot 3	Plan & Award	May 13, 1839	Feb. 3, 1840	Feb. 13, 1840 Feb. 20, 1840	12, 13, 14	47 88270
King	Con. 8, Line bet. Lots 5 and 6.	Plan & Award		Jun. 17, 1840			65 331511
King	Limit between Concessions 8 and 9	Plan & Award		Jun. 17, 1840			65 331512
Kingston	Concession 1, Lots 23 and 24	Plan & Award	Apr. 11, 1839	Nov. 6, 1839	Dec. 5, 1839 Dec. 12, 1839 Dec. 19, 1839	66 to 71 (incl.)	13 383582
Kingston (Western Addition)	Concessions 3, 4 & 5, Lots 1 to 10	Plan & Award	Feb. 9, 1841	*			13 383581
Kingston, Town of	Park Lots 1 & 2	Plan & Award	Aug. 26, 1840	Apr. 26, 1841			13 383583
Lancaster	Con. 1, east & west half of Lot 9	Plan & Award	Apr. 1, 1840	Jan. 28, 1842			14 58008
Lancaster	Concession 2 & 3, Lots 14 to 38	Award	Apr. 1, 1840	Apr. 1, 1840			14 58006
Lochiel	Concession 1, Lots 12 to 14	Plan & Award	July 22, 1842	Mar. 1, 1843			14 58011
Lochiel	Concession 1, Lots 12 to 38	Plan & Award	July 22, 1842	Mar. 1, 1843			14 58010
Loughborough	Concession 1 & 2, Lots 1 to 26 (Affirmed by Raile v. Cronson (1859) 9 U.C.C.P. 9 (C.A.))	Plan & Award	Mar. 9, 1842	*			13 383576
Loughborough	Concession 3 & 4, Lots 1 to 12	Plan & Award	May 20, 1839	May 11, 1839	Dec. 5, 1839 Dec. 12, 1839 Dec. 19, 1839	38, 73, 74, 75	13 383580
Loughborough	Concession 3 & 4, Lots 13 to 16	Plan & Award	Feb. 12, 1840	Apr. 8, 1841			13 383579
Loughborough	Concession 5 & 6, Lots 1 to 13	Award	Feb. 12, 1840	*			13 383578
Listeriaal Inform	otion						ng 0



Certified Copy

Township	Description of Lands Affected	Documents	Date of <u>Documents</u>	Filed in Land Reg. <u>Office</u> <u>On</u>	Published in Upper Canada <u>Gazette</u> <u>On</u>	M.N.R. Index No:	Deposited In Registry Office Off. Under No. Dep. No.
Loughborough	Concession 5 & 6, Lots 13 to 17	Award	Mar. 10, 1842	*			13 383577
Louth	Concession Broken Front, limit bet. Lots 1 & 2 and south limit of Lot 2	Plan & Award	May 14, 1840	Nov. 1840			30 472692
Louth	Con. 1, Road Allowance bet. Lots 2 & 3, N.E. & S.E. angles of Lot 1	Plan & Award	June 24, 1841	Jan. 7, 1842			30 472693
Louth	Concession 4, N.E. angle of Lot 8, S.E. angle of Lot 8 and S.W. angle of Lot 7	Plan & Award	Sept. 15, 1842	Apr. 10, 1843			30 472694
Marysburgh	Concession 1 and 2 south of Bay of Quinte, Lots 1 to 11	Plan & Award	June 13, 1839	Jan. 11, 1840	Jan. 23, 1840 Jan. 30, 1840	80, 81, 82	47 88269
Marysburgh	Concession 2 north of Black River, Lots 1 to 12	Plan & Award	Oct. 31, 1839	June 5, 1840	June 11, 1840 June 18, 1840 June 25, 1840	83, 84, 85	47 88272
Norwich	Concession 3, Limit bet. Lots 4 & 5	Plan & Award	June 12, 1839	Jan. 12, 1840	Jan. 9, 1840 Jan. 16, 1840 Jan. 23, 1840 Jan. 30, 1840	86, 87, 88	41 283326
Oakland, South Dumphries, Brantford, Burford, Blenheim	Boundary bet. Townships of Oakland and Brantford being northeast boundaries of Concessions 1 to 6	Plan & Award	Sept. 14, 1841	Apr. 11, 1841			2 A-278819
Oxford (East)	Concession 1, west limit of Lot 21 (Limit bet. East Oxford and Gore of West Oxford)	Plan & Award	Dec. 28, 1841	July 20, 1842			41 293330
Oxford (East)	Concession 1, Line bet. North Half & South Half of Lot 21	Plan & Award	Apr. 21, 1842	Nov. 11, 1842			41 293331
Pelham	Concession 7, Line bet. Lots 3 & 4	Plan & Award	Nov. 18, 1839			89, 90	
Pelham	Concessions 7 and 8, Line bet. Lots 1 and 2	Plan & Award	Sept. 26, 1839		Mar. 4, 1841 Mar. 11, 1841 Mar. 18, 1841 Mar. 25, 1841	91, 92, 93	
Raleigh	Concession 1, Line bet. Lots 20 & 21	Award	Dec. 17, 1839		Jan. 2, 1840 Jan. 9, 1840 Jan. 16, 1840 Jan. 23, 1840		
Roxborough & Cornwall	Concessions 1 to 10 (incl.) line bet. Lots 1 and A	Plan		Jan. 5, 1841			52 159682
Saltfleet	Concession 1, Front angles of Lot 33	Plan & Award	July 26, 1839	Jan. 28, 1840		103, 104, 105, 106	62 266966 CD
Saltfleet	Concessions 6 & 7, corners of Lots 1 to 12 on the Road Allowance bet. Concessions 6 and 7	Plan & Award	May 25, 1839	Nov. 26, 1839		100, 101, 102	62 266964 CD
Sandwich, Anderdon	Road Allowance bet. Lot 1 Con. 1 Twp. Of Sandwich and Lot 42 Con. 1, Twp. Of Anderdon	Plan & Award	Apr. 7, 1840	Jan. 19, 1841			12 899439



<u>Township</u>	Description of Lands Affected	Documents	Date of <u>Documents</u>	Filed in Land Reg. <u>Office</u> <u>On</u>	Published in Upper Canada <u>Gazette</u> <u>On</u>	M.N.R. Index No:	Certified Copy Deposited In Registry Office Off. Under No. Dep. No.
Sandwich	Concessions 1 & 2, Parts of Lot 129	Plan & Award	May 7, 1840	Jan. 19, 1841			12 899440
Sidney	Concession 1, Lots 4 to 38	Plan		Jun. 6, 1841		136	21 323843
Sidney	Concession 2, Block A & Lots 1 to 38	Plan		Jun. 6, 1841		135	21 323845
Sidney	Concession 3, Block A & Lots 1 to 38	Plan	Dec. 1840	*		137	21 323844
Sidney	Concession 5, Block A & Lots 1 to 38	Plan	Nov. 25, 1840	*			21 323841
Sidney	Concession 9, Block A & Lots 1 to 38	Plan	July 27, 1842	July 28, 1842		138	21 323842
Sophiasburgh	Concession 1 Produced and Concession 1 & 2 (B.F.), Lots 54 to 65	Plan & Award	July 10, 1839	Feb. 15, 1840	Feb. 20, 1840 Feb. 27, 1840 Mar. 5, 1840	98, 99	47 88274
Sophiasburgh	Concession 1 West of Green Point, Lots 5 to 39	Plan & Award	Oct. 4, 1842	Oct. 8, 1842			47 88277
Sophiasburgh	Concession 1 West of Green Point, Lots 40 to 54	Plan & Award	Dec. 16, 1839	Oct. 16, 1840	Oct. 22, 1840 Oct. 29, 1840 Nov. 5, 1840	50, 94, 95	47 88276
Sophiasburgh	Concession 2 West of Green Point, Lots 54 to 79	Plan & Award	May 28, 1839	Dec. 23, 1839	Jan. 2, 1840 Jan. 9, 1840 Jan. 16, 1840	49, 70, 96, 97	47 88268
Stamford & Thorold	Boundary Township of Stamford & Thorold	Plan & Award	Sept. 26, 1839		Apr. 9, 1840 Apr. 16, 1840 Apr. 23, 1840	111	
Thorold	Line bet. Lots 33 & 34	Plan & Award	Nov. 4, 1839		May 7, 1840	114, 115	
Thorold	Lots 135 to 157 (incl.)	Plan & Award	Sept. 20, 1839		Apr. 9, 1840 Apr. 16, 1840 Apr. 23, 1840	112, 113	
Thurlow	Concession 1, Lots 4 & 5	Plan		Nov. 14, 1840			21 323847
Thurlow	Concession 1, Lots 5 to 31 incl. (Part of the Award cited in Vivian v. Campbell (1858) 7 U.C.C.P. 175 (C.A.))	Plan	July 27, 1842	July 28, 1842			21 323846
Thurlow	Concession 2, Lots 1 to 31	Plan	Dec. 18, 1841			139	
Westminster	Broken Front Concession B & Concession 1, Boundaries Lots 46 and 47	Plan & Award	Nov. 8, 1839		June 11, 1840 June 18, 1840 June 25, 1840 July 2, 1840 July 9, 1840	45, 121	37 420269
Windham	Boundary bet. Concessions 13 & 14, across Lots 19 to 24 (incl.)	Plan & Award	Nov. 3, 1840	Dec. 15, 1841			37 420269
Woodhouse	Boundary bet. Concessions 3 & 4, across Lots 7 to 18 (incl.)	Plan & Award	Apr. 7, 1841	*			37 420270