Association of Ontario Land Surveyors




Practice Manual


List of Confirmed Water Boundaries under the Boundaries Act

THE FOLLOWING IS ALIST OF BOUNDARIES ACT PLANS THAT HAVE CONFIRMED THE POSITION OF A WATER BOUNDARY OR INNER LIMIT OF A ROAD ALLOWANCE OR RESERVE, WHICH BOUNDARY WAS DEPENDENT ON THE ORIGINAL POSITION OF THE NATURAL BOUNDARY.


THIS LIST IS FROM THE RECORDS OF THE DIRECTOR OF TITLES, SURVEY STANDARDS AND TITLE EXAMINATION OFFICE, REAL PROPERTY REGISTRATION BRANCH OF THE MINISTRY OF CONSUMER AND COMMERCIAL RELATIONS – 1986.



| <u>Number</u> | <u>Township</u> | Description | Date of Certification of Confirmation | <u>Reg. No.</u> of Plan | <u>R. O.</u> <u>Office</u> |
|---------------|----------------------|--|--|----------------------------|-------------------------------|
| BA-1981 | Amabel | Boundary between Lot 20, Con. II and Chesley Lake | March 15, 1982 | D-28 (L.T) | 3 |
| BA-384 | Albemarle | Inner Limit of Original Shore Road Allowance; Part of Lot 35, Con. VII, E.B.R. | October 19, 1972 | D-8 (LT) | 3 |
| BA-385 | Albemarle | Inner Limit of Original Shore Road Allowance; Part of Lot 35, Con. VII, E.B.R. | October 19, 1972 | D-9 (LT) | 3 |
| BA-386 | Albemarle | Inner Limit of Original Shore Road Allowance; Part of Lot 35, Cons. VII & VIII, E.B.R. | October 19, 1972 | D-10 (LT) | 3 |
| BA-1052 | Albemarle | Inner Limit of Original Shore Road Allowance; Part of Lot 34, Con. VIII, E.B.R. | August 11, 1977 | D-23 (LT) | 3 |
| BA-1053 | Albemarle | Inner Limit of Original Shore Road Allowance; Part of Lot 33, Con. X, E.B.R. | August 11, 1977 | D-24 (LT) | 3 |
| BA-1054 | Albemarle | Inner Limit of Original Shore Road Allowance; Part of Lots 32 & 33, Con. X, E.B.R. | August 11, 1977 | D-25 (LT) | 3 |
| BA-985 | Armour | Inner Limit of Original Shore Road Allowance; Part of Lot 19, Con. V | May 25, 1977 | D-69 (LT) | 42 |
| BA-83 | Ashmore | C.N.R. Lands; Inner Limit of 66' Reserve Adjoining Kenogamisis Lake | June 30, 1965 | 74722 (LT) | 55 |
| BA-1069 | Baxter | Inner Limit of Original Shore Road Allowance; Part of Lot 38, Con. X | August 22, 1977 | D-173 | 35 |
| BA-1620 | Baxter (in front of) | Original Boundary of Island 112 in Georgian Bay | September 5, 1979 | D-174 (LT) | 35 |
| BA-953 | Bethune | Inner Limit of Original Shore Road Allowance; Part of Lot 7, Con. XIV | November 12, 1976 | D-64 (LT) | 42 |
| BA-154 | Bidwell | Inner Limit of Original Shore Road Allowance Part of Lot 6. Con. II | January 13, 1969 | T-11168 (R) | 31 |
| BA-1877 | Bracebridge | Inner Limit of Original Shore Road Allowance; Part of Registered Plans 9 and 19 (formerly in the Township of Macaulay) | April 21, 1981 | D-177 (LT) | 35 |
| BA-118 | Brunel | Inner Limit of Original Shore Road Allowance; Part of Lots 5 and 6, Con. X (Mary's Lake) | September 21, 1966 | M-425 (LT) | 35 |




| <u>Number</u> | Township | Description | Date of Certification of Confirmation | <u>Reg. No.</u> of Plan | <u>R. O.</u> <u>Office</u> |
|---------------|-----------|--|--|----------------------------|-------------------------------|
| BA-119 | Brunel | Inner Limit of Original Shore Road Allowance; Part of Lots 6 and 7, Con. X (Muskoka River) | September 21, 1966 | M-426 (LT) | 35 |
| BA-120 | Brunel | Inner Limit of Original Shore Road Allowance; Part of Lots 3 and 4, Con. X (Mary's Lake) | September 21, 1966 | M-427 (LT) | 35 |
| BA-117 | Chaffey | Part of Boundary Between Lots 10 and 11, Con. XII and Lake Waseosa | August 31, 1966 | BA-117 Musk.9 | 35 |
| BA-84 | Colter | C.N.R. Lands; Inner Limit of 66' Reserve Adjoining Scroll Lake, Turkey Lake and Partridge Lake. | June 30, 1965 | 74723 (LT) | 55 |
| BA-77 | Croft | Part of Boundary Between Lots 2 and 3, Con. IX and Walley Lake | September 8, 1965 | Plan 256 (LT) 3 Sheets | 42 |
| BA-82 | Croll | C.N.R. Lands; Inner Limit of 66' Reserve Adjoining Kenogamisis Lake | June 30, 1965 | 74721 (LT) | 55 |
| BA-271 | Denison | Boundary Between Lots 1 and 2, Con. V and Zilch Lake | March 3, 1972 | D-139 (LT) | 53 |
| BA-2188 | Draper | Inner Limit of Original Shore Road Allowance; Part of Lot 29, Con. VI | January 21, 1985 | 186845 (R) | 35 |
| BA-641 | Dungannon | Part of Boundary Between Lots 28 and 29, E.H.R. and Tait Lake and Stimears Lake | April 11, 1975 | M-28 (LT) | 21 |
| BA-642 | Dungannon | Part of Boundary Between Lots 26, 27 and 28, E.H.R. and Gould Lake and Stimears Lake | April 11, 1975 | M-29 (LT) | 21 |
| BA-644 | Dungannon | Part of Boundary Between Lot 32 and Tait Lake | April 11, 1975 | M-31 (LT) | 21 |
| BA-645 | Dungannon | Part of Boundary Between Lots 31 and 32, E.H.R. and Tait Lake | April 11, 1975 | M-32 (LT) | 21 |
| BA-646 | Dungannon | Part of Boundary Between Lots 27, 28, 29 and 30, E.H.R. Gould Lake, Mud Lake, Tait Lake and Stimears Lake | April 11, 1975 | M-33 (LT) | 21 |
| BA-647 | Dungannon | Part of Boundary Between Lot 28, E.H.R. and Gould Lake | April 11, 1975 | M-34 (LT) | 21 |
| BA-648 | Dungannon | Part of Boundary Between Lots 26 and 27, E.H.R. and Stimears Lake | April 11, 1975 | M-35 (LT) | 21 |




| <u>Number</u> | <u>Township</u> | Description | Date of Certification of Confirmation | <u>Reg. No.</u> of Plan | <u>R. O.</u> Office |
|---------------|------------------|--|--|----------------------------|------------------------|
| BA-423 | Dysart | Inner Limit of Original Shore Road Allowance; Part of Lots 4 and 5, Con. V | May 3, 1973 | 65248 (R) | 19 |
| BA-499 | East Flamborough | Centreline of Grindstone Creek; Part of Lot 7, Con. III | December 27, 1973 | M-9 (LT) | 62 |
| BA-285 | Eastnor | Part of Boundary Between Lot 28, Con. VI, E.B.R. and Isthmus Bay of Georgian Bay | May 29, 1972 | D-4 (LT) | 3 |
| BA-942 | Eastnor | Part of Boundary Between Lots 38 and 39, Con. IV, W.B.R. and Stokes Bay of Lake Huron | November 2, 1976 | D-11 (LT) | 3 |
| BA-943 | Eastnor | Part of Boundary Between Lots 38 and 39, Con. IV, W.B.R. and Stokes Bay of Lake Huron | November 2, 1976 | D-12 (LT) | 3 |
| BA-944 | Eastnor | Part of Boundary Between Lots 38 and 39, Con. IV, W.B.R. and Stokes Bay of Lake Huron | November 2, 1976 | D-13 (LT) | 3 |
| BA-945 | Eastnor | Part of Boundary Between Lots 38 and 39, Con. IV, W.B.R. and Stokes Bay of Lake Huron | November 2, 1976 | D-14 (LT) | 3 |
| BA-946 | Eastnor | Part of Boundary Between Lots 37 and 38, Con. IV, W.B.R. and Big River and Stokes Bay of Lake Huron | November 2, 1976 | D-15 (LT) | 3 |
| BA-947 | Eastnor | Part of Boundary Bet. Lot 38, Con. III and Con. IV, W.B.R. and Big River | November 2, 1976 | D-16 (LT) | 3 |
| BA-948 | Eastnor | Part of Boundary Bet. Lot 38, Con. III, W.B.R. and Big River | November 2, 1976 | D-17 (LT) | 3 |
| BA-949 | Eastnor | Part of Boundary Between Lot 37, Con. IV, W.B.R. and Stokes Bay of Lake Huron | November 2, 1976 | D-18 (LT) | 3 |
| BA-952 | Eastnor | Centreline of Big River in Lot 39, Con. III, W.B.R. | November 2, 1976 | D-21 (LT) | 3 |
| BA-2018 | Elizabethtown | Part of Boundary Between Lot 37, Con. I and St. Lawrence River | December 13, 1982 | 135064 (R) | 28 |
| BA-690 | Faraday | Inner Limit of Original Shore Road Allowance; Part of Lot 10, Con. XV | July 3, 1975 | 2073 (R) | 21 |
| BA-45 | Franklin | Inner Limit of Original Shore Road Allowance; Part of Lot 24, Con. X (Lot 14, Registered Plan 17) | August 16, 1963 | BA-45 Musk. 5 (R) | 35 |




| <u>Number</u> | <u>Township</u> | Description | Date of Certification of Confirmation | <u>Reg. No.</u> <u>of Plan</u> | <u>R. O.</u> <u>Office</u> |
|---------------|---|---|--|-----------------------------------|-------------------------------|
| BA-65 | Gordon | Inner Limit of Original Shore Road Allowance; Part of Lot 20, East Range | December 16, 1964 | T-5840 (R) | 31 |
| BA-181 | Haileybury | Part of Boundary Between Plan M-58, N.B. and Lake Timiskaming | March 9, 1970 | D-47 (LT) | 54 |
| BA-284 | Hamilton | Part of Boundary Between Lot 24, Con. IX and Rice Lake | May 16, 1972 | 420-Misc. (R) | 39 |
| BA-105 | Hawkesbury | Boundary of Mill Creek | August 26, 1966 | M-9 (LT) | 46 |
| BA-107 | Hawkesbury | Boundary of Mill Creek | August 25, 1966 | M-11 (LT) | 46 |
| BA-108 | Hawkesbury | Boundary of Mill Creek | August 25, 1966 | M-12 (LT) | 46 |
| BA-114 | Hawkesbury | Part of Southern Boundary of Ottawa River | August 26, 1966 | M-19 (LT) | 46 |
| BA-115 | Hawkesbury | Part of Southern Boundary of Ottawa River | August 26, 1966 | M-20 (LT) | 46 |
| BA-116 | Hawkesbury | Part of Southern Boundary of Ottawa River | August 25, 1966 | M-21 (LT) | 46 |
| BA-82 | Houck | C.N.R. Lands; Inner Limit of 66' Reserve Adjoining Kemogamisis Lake and Octopus Lake | June 30, 1965 | 74721 (LT) | 55 |
| BA-1548 | Humphrey | Inner Limit of Original Shore Road Allowance; Part of Lot 10, Con. VI | May 22, 1979 | 82902 (R) | 42 |
| BA-56 | Johnson | Part of Boundary Bet. Lot 7, Con. V and Diamond Lake | August 14, 1964 | 56638 (LT) | 1 |
| BA-124 | Kilkenny and Unsurveyed Territory South thereof | C.N.R. Lands; Inner Limit of 66' Reserve Adjoining Postagoni River and Lake Nipigon | January 9,1967 | 79202 (LT) | 55 |
| BA-123 | Kitto | C.N.R. Lands; Inner Limit of 66' Reserve Adjoining Blackwater River | January 9, 1967 | 79201 (LT) | 55 |
| BA-85 | Leduc | C.N.R. Lands; Inner Limit of 66' Reserve Adjoining Blackwater Lake, Noble Lake and Westman Lake | June 30, 1965 | 74724 (LT) | 55 |
| BA-85 | Legault | C.N.R. Lands; Inner Limit of 66' Reserve Adjoining Indian Lake, Partridge Lake and Namewaminikan River | June 30, 1965 | 74724 (LT) | 55 |




| <u>Number</u> | Township | Description | Date of Certification of Confirmation | <u>Reg. No.</u> <u>of Plan</u> | <u>R. O.</u> <u>Office</u> |
|---------------|-------------|---|--|-----------------------------------|-------------------------------|
| BA-989 | Lindsay | Inner Limit of Original Shore Road Allowance; Part of Lot 21, Con. VIII, E.B.R. | June 24, 1977 | 1037 (R) | 3 |
| BA-84 | Lindsley | C.N.R. Lands; Inner Limit of 66' Reserve Adjoining Ess Lake, Wild Goose Lake, Porthos Lake and Scroll Lake | June 30, 1965 | 74723 (LT) | 55 |
| BA-25 | Lutterworth | Inner Limit of Original Shore Road Allowance; Part of Lot 13, Con. XII | November 24, 1961 | 439 (R) | 19 |
| BA-1877 | Macaulay | Inner Limit of Original Shore Road Allowance; Plans 8 and 19, Town of Bracebridge | April 21, 1981 | D-177 (LT) | 35 |
| BA-153 | McClintock | Inner Limit of Original Shore Road Allowance; Part of Lot 7, Con. XII | September 27, 1968 | 41979 (R) | 19 |
| BA-122 | McComber | C.N.R. Lands; Inner Limit of 66' Reserve Adjoining Blackwater River | January 9, 1967 | 79200 (LT) | 55 |
| BA-185 | McIntyre | Inner Limit of Original Shore Road Allowance; Mining Location 7, Herrick's Survey | May 29, 1970 | D-27 (LT) | 55 |
| BA-2101 | McIntyre | Boundaries of Original Shore Road Allowance; Northeast Subdivision, Section 52 | November 23, 1983 | 55D-104 (LT) | 55 |
| BA-156 | Medora | Inner Limit of Original Shore Road Allowance; Part of Lot 8, Con. 'B', Big Island | February 19, 1969 | D-125 (LT) | 35 |
| BA-78 | Mills | Inner Limit of Original Shore Road Allowance; Part of Lot 35, Con. XI | August 31, 1965 | M-260 (LT) | 42 |
| BA-212 | Nepean | Boundary Between Lot 16, Con. I, O.F. and Ottawa River | June 28, 1971 | 594330 (R) | 5 |
| BA-179 | Niagara | Eastern Boundary of Four Mile Creek and Four Mile Pond And Southern Boundary of Lake Ontario, Plan 176 | December 10, 1969 | M-11 (LT) | 30 |
| BA-1360 | Niagara | Boundary of Niagara River; Ball to King Streets, Plan 30 | July 24, 1978 | M-15 (LT) | 30 |
| BA-1361 | Niagara | Boundary of Niagara River; Ball to Melville Sts., Plan 30 | July 24, 1978 | M-16 (LT) | 30 |
| BA-1362 | Niagara | Boundary of Niagara River; Melville to Nelson Sts., Plan 30 | July 24, 1978 | M-17 (LT) | 30 |
| BA-1363 | Niagara | Boundary of Niagara River; Nelson St. to Garrison Reserve | July 24, 1978 | M-18 (LT) | 30 |



| <u>Number</u> | <u>Township</u> | Description | Date of Certification of Confirmation | <u>Reg. No.</u> <u>of Plan</u> | <u>R. O.</u> <u>Office</u> |
|---------------|-----------------|--|--|-----------------------------------|-------------------------------|
| BA-51 | Nicol | Boundaries of Mining Claims R.S.C. 92 and R.S.C. 106 | January 17, 1964 | 139488 Tem. (LT) | 54 |
| BA-82 | Oakes | C.N.R. Lands; Inner Limit of 66' Reserve Adjoining Heald Lake | June 30, 1965 | 74721 (LT) | 55 |
| BA-148 | Oakville | Boundary of Lake Ontario | March 12, 1968 | M-8 (LT) | 20 |
| BA-149 | Oakville | Boundary of Twelve Mile Creek | March 12, 1968 | M-9 (LT) | 20 |
| BA-150 | Oakville | Boundary of Twelve Mile Creek | March 12, 1968 | M-10 (LT) | 20 |
| BA-151 | Oakville | Boundary of Lake Ontario and Bronte Harbour | March 12, 1968 | M-11 (LT) | 20 |
| BA-159 | Oakville | Boundary of Lake Ontario and Oakville Harbour | March 24, 1968 | 276256 (R) | 20 |
| BA-128 | Pickering | Eastern Boundary of Frenchman's Bay; Part of Lot 23, Range III, Broken Front Concession | July 27, 1967 | M-89 (LT) | 40 |
| BA-35 | Ryde | Inner Limit of Original Shore Road Allowance; Part of Lot 29, Con. VIII | October 18, 1962 | BA-35 Musk. 3 (R |) 35 |
| BA-2176 | St. Joseph | Inner Limit of Original Shore Road Allowance; Lot 21, Con. 'M' | December 19, 1984 | D-74 (LT) | 1 |
| BA-1725 | St. Vincent | Part of Boundary Between Lot 25, Con. VI and Georgian Bay | April 21, 1980 | 1031 (R) | 16 |
| BA-389 | Stisted | Part of Boundary Between Lot 26, Con. XIV and The Buck River | November 6, 1972 | M-494 (LT) | 35 |
| BA-390 | Stisted | Part of Boundary Between Lot 26, Con. XIV and Buck Lake and Fawn Lake | November 6, 1972 | M-495 (LT) | 35 |
| BA-123 | Summers | C.N.R. Lands; Inner Limit of 66' Reserve Adjoining | January 9, 1967 | 79201 (LT) | 55 |
| BA-39 | Sunnidale | Blackwater River and Unnamed Lake Part of Boundary Between Lot 2, E.S.R., Con. XIV, Lot 4, Con. XV and Nottawasaga River | June 10, 1963 | 179256 (R) | 51 |
| BA-64 | Sydenham | Part of Boundary Betwee Lot 36, B.F. Con. and Owen Sound of Georgian Bay | December 9, 1964 | 815 (R) | 16 |



| <u>Number</u> | <u>Township</u> | Description | Date of Certification of Confirmation | <u>Reg. No.</u> of Plan | <u>R. O.</u> <u>Office</u> |
|---------------|--|--|--|----------------------------|-------------------------------|
| BA-188 | Thorold | Part of Boundary Between Lot 201 and Lot 201, B.F. and the Welland River | July 9, 1970 | M-7 (LT) | 59 |
| BA-189 | Thorold | Part of Boundary Between Lot 203, B.F. and Lot 213, B.F. and the Welland River | July 9, 1970 | M-8 (LT) | 59 |
| BA-191 | Thorold | Part of Boundary Between Lot 202, B.F. and Lot 203, B.F. and the Welland River | July 9, 1970 | M-10 (LT) | 59 |
| BA-941 | Tosorontio | Centreline of Boyne River; Part of Lots 7 & 8, Con. I | November 1, 1976 | D-3 | 51 |
| BA-125 | Unsurveyed Territory (Nipigon Provincial Forest) | C.N.R. Lands; Inner Limit of 66' Reserve Adjoining Keemle Lake, Lake Nipigon, Shamrock Lake, Sinclair Lake and Wanogu Lake | January 9, 1967 | 79203 (LT) | 55 |
| BA-132 | Vaughan | Boundary of Humber River in Part of Lot 8, Con. VII | September 29, 1967 | M-1108 (LT) | 65 |
| BA-133 | Vaughan | Boundary of Humber River in Part of Lot 8, Con. VII | September 29, 1967 | M-1109 (LT) | 65 |
| BA-135 | Vaughan | Boundary of Humber River in Part of Lots 9 & 10, Con. VII | September 29, 1967 | M-1111 (LT) | 65 |
| BA-136 | Vaughan | Boundary of Humber River in Part of Lot 10, Con. VII | September 29, 1967 | M-1112 (LT) | 65 |
| BA-137 | Vaughan | Boundary of Humber River in Part of Lots 10 & 11, Con. VII | September 29, 1967 | M-1113 (LT) | 65 |
| BA-122 | Vincent | C.N.R. Lands; Inner Limit of 66' Reserve Adjoining Blackwater River | January 9, 1967 | 79200 (LT) | 55 |
| BA-1684 | West Lincoln | Centreline of Twenty Mile Creek in Part of Lot 7, Con. IX | January 30, 1980 | M-87 (LT) | 30 |
| BA-1686 | West Lincoln | Centreline Twenty Mile Creek in Pt. of Lots 6 & 7, Con. IX | January 30, 1980 | M-89 (LT) | 30 |
| BA-1692 | West Lincoln | Centreline of Twenty Mile Creek in Part of Lot 9, Con. IX | January 30, 1980 | M-95 (LT) | 30 |
| BA-1694 | West Lincoln | Centreline of Twenty Mile Creek in Part of Lots 9, 10 and 11, Con. IX | January 30, 1980 | M-97 (LT) | 30 |
| BA-1695 | West Lincoln | Centreline Twenty Mile Creek in Pt. of Lots 10 & 11, Con. IX | January 30, 1980 | M-98 (LT) | 30 |
| BA-169 | Wood | Inner Limit of Original Shore Road Allowance; Part of Lot 1 (Letter), Con. XIX | August 22, 1969 | M-459 (LT) | 35 |



| Number | Township | Description | Date of Certification of Confirmation | <u>Reg. No.</u> of Plan | <u>R. O.</u> Office |
|--------|----------|---|--|----------------------------|------------------------|
| BA-170 | Wood | Inner Limit of Original Shore Road Allowance; Part of Lot 1 (Letter), Con. XIX | August 22, 1969 | M-460 (LT) | 35 |
| BA-735 | Wood | Inner Limit of Original Shore Road Allowance; Part of Lot 29, Con. XVIII | September 29, 1969 | D-154 (LT) | 35 |
| BA-736 | Wood | Inner Limit of Original Shore Road Allowance; Part of Lots 26 and 27, Con. XX | September 29, 1969 | D-155 (LT) | 35 |
| BA-737 | Wood | Inner Limit of Original Shore Road Allowance; Part of Lots 26 and 27, Con. XIX | September 29, 1969 | D-156 (LT) | 35 |
| BA-738 | Wood | Inner Limit of Original Shore Road Allowance; Part of Lot 25, Con. XIX | September 29, 1969 | D-157 (LT) | 35 |